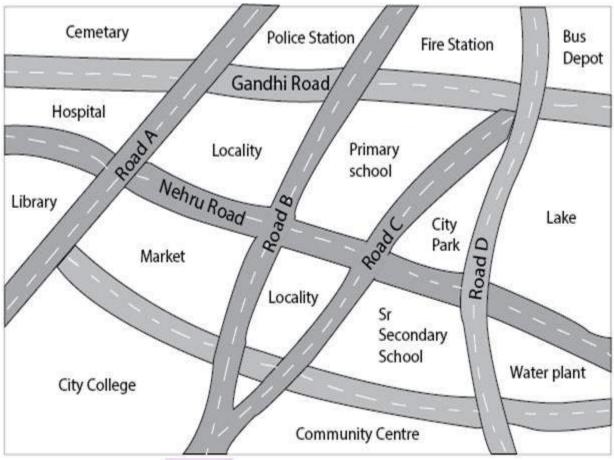
Exercise 10.2

Page No: 157

1. Look at the given map of a city.



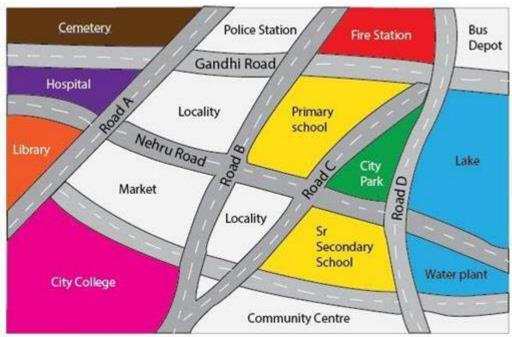
Answer the following:

- (a) Colour the map as follows: Blue-water, red-fire station, orange-library, yellow schools, Green Park, Pink College, Purple Hospital, Brown-Cemetery.
- (b) Mark a green 'X' at the intersection of Road C and Nehru Road, Green 'Y' at the intersection of Gandhi Road and Road A.
- (c) In red, draw a short street route from library to the bus depot.
- (d) Which is the further east, the city park or the market?
- (e) Which is further south, the primary School or the Sr. Secondary School?



Solution:

(a)

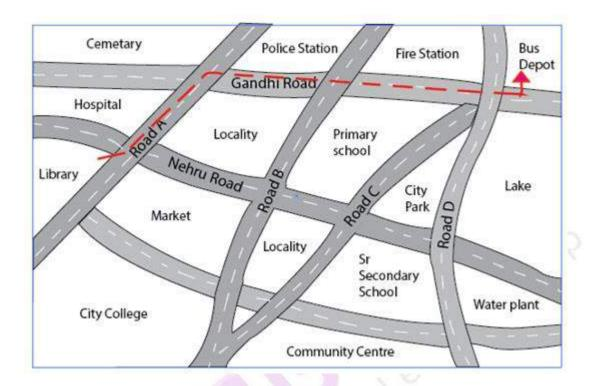








(c)



- d) City Park
- e) Sr. Secondary School
- 2. Draw a map of your class room using proper scale and symbols for different objects.

Solution:

Can be anything. For your reference we have shared one classroom picture:





3. Draw a map of your school compound using proper scale and symbols for various features like playground, main building garden etc.

Solution: Do it yourself

4. Draw a map giving instructions to your friends so that she reaches your house without any difficulty.

Solution: Do it yourself