CHAPTER 24

Rulers and Buildings

Figure 24.1 shows the first balcony of the Qutb Minar. Qutbuddin Aybak had constructed this around 1199 AD. Notice the pattern created under the balcony by the small arches and geometrical designs. Can you find two bands of inscriptions under the balcony? These are in Arabic. Notice that the surface of the minar is curved and angular. Placing an inscription on such a surface requires great precision. Only the most skilled craftspersons could perform this task. Remember that very few buildings were made of stone or brick 800 years ago. What would have been the impact of a building like the Qutb Minar on observers in the thirteenth century?

Between the eighth and the eighteenth centuries kings and their officers built two kinds of structures: the first were forts, palaces and tombs - safe, protected and grandiose places of rest in this world and the second were structures meant for public activity including temples, mosques, tanks, wells, caravan serais and bazaars. Kings were expected to care for their subjects, and by making structures for their use and comfort, rulers hoped to win their praise. Construction activity was also carried out by others, including merchants. They built temples, mosques and wells. However, domestic architecture – large mansions (*havelis*) of merchants – has survived only from the eighteenth century.



Figure 24.1: Qutb Minar is five storeys high. The band of inscriptions you see are under its first balcony. The first floor was constructed bv Qutbuddin Aybak and the rest by Iltutmish around 1229. Over the vears it was damaged bylightning and earthquakes and repaired by later kings.



Fig 24.2a Screen in the Quwaat al-Islam mosque, Delhi.

Engineering Skills and Construction

Monuments provide an insight into the technologies used for construction. Take something like a roof for example. We can make this by placing wooden beams or a slab of stone across four walls. But the task becomes difficult if we want to make a large room with an elaborate superstructure. This requires more sophisticated skills.

Between the seventh and tenth centuries architects started adding more rooms, doors and windows to buildings. Roofs, doors and windows were still made by placing a horizontal beam across two vertical columns, a style of architecture called "trabeate" or "corbelled". Between the eighth and thirteenth centuries the trabeate style was used in the construction of temples, mosques, tombs and in buildings attached to large stepped-wells.

Visit old temples or Masjids near your place and look for examples of trabeate style (style in which the roof is supported by beams placed on pillars).

206 Culture and Communication

technique used in the construction of an arch.

This way of supporting the roofs required placing pillars near each other and large open halls could not be built. Can you figure out why?

Temple Construction in the Early Eleventh Century

The Kandariya Mahadeva temple dedicated to Shiva was constructed in 999 AD by King Dhangadeva.

Fig. 24.3b is the plan of the temple of the Chandela dynasty. An ornamented gateway led to an entrance, and the main hall (mahamandapa) where dances were performed. The image of the chief deity was


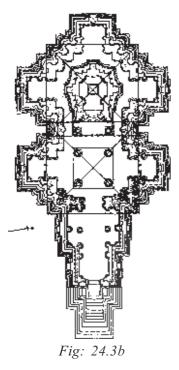


Fig 24.3a The Kandariya Mahadeva Temple of lord shiva.



only the king, his immediate family and priests gathered. The Khajuraho complex contained royal temples where common people were not allowed entry. The temples were decorated with elaborately carved sculptures.

The Rajarajeshvara temple at Thanjavur had the tallest *shikhara* amongst temples of its time. Constructing it was not easy because there were no cranes in those days and the 90 tonne stone for the top of the *shikhara* was too heavy to lift manually. So the architects built an inclined path to the top of the temple, placed the boulder on rollers and rolled it all the way to the top. The path started more than four kilometres away so that it would not be too steep. The path dismantled after the temple was constructed.

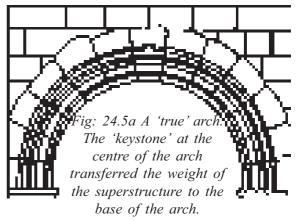





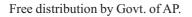
Fig: 24.5b True arch; detail from the Alai Darwaza (early fourteenth century). Quwwat al-Islam mosque, Delhi.



A new way of building

Two technological and stylistic developments are noticeable from the twelvth century:

(1) The weight of the superstructure above the doors and windows was sometimes carried by arches. The roof too used this principle and was converted into vaults and domes. This architectural form is called "arcuate".



Rulers and Buildings 207

۲

Fig: 24.4 Brijadishwara Temple at Tanjore

• Compare Figures 24.2a and 24.2b with 24.5a and 24.5b.

(2) Limestone cement was increasingly used in construction. This was very high quality cement, which, when mixed with stone chips hardened into concrete. This made construction of large structures easier and faster. Arches, domes and limestone mortar were used extensively in buildings after 1190 AD. Take a look at the construction site in Figure 24.6.

• Describe what the labourers are doing, the tools shown, and the means of carrying stones.



Fig: 24.6 A painting from the Akbar Nama (dated 1590-1595), showing the construction of water gate at Agra Fort.

208 Culture and Communication

 Do you think these new techniques could be used to build large halls and tall buildings?

Building Temples, Mosques and Tanks

Temples and mosques were beautifully constructed because they were places of worship. They were also meant to demonstrate the power, wealth and devotion of the patron. Take the example of the Rajarajeshvara temple. An inscription mentions that it was built by King Rajarajadeva for the worship of his god, Rajarajeshvara. Notice how the name of the ruler and the god are very similar. The king took the god's name because it was auspicious and he wanted to appear like a god. Through the rituals of worship in the temple one god (Rajarajadeva) honoured another (Rajarajeshvara).

You may recall that the Kakatiya capital city – Orugallu was so designed as to have the temple of Svayambhu Shiva at the centre. This was built by the Kakatiyas to proclaim their power and status as independent kings. ()

The largest temples were all constructed by kings. The other, lesser deities in the temple were gods and goddesses of the allies and subordinates of the ruler. The temple was a miniature model of the world ruled by the king and his allies. As they worshipped their deities together in the royal temples, it seemed as if they brought the just rule of the gods on earth.

The kings and nobles endowed the temples with land, gold and jewels so that worship of the gods could be carried on a



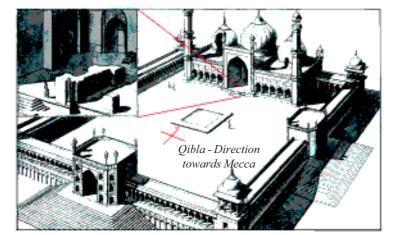


Fig 24.7 Plan of the Jami masjid built by Shah Jahan in his new capital at Shahjanabad 1650-1656.

grand scale. By 1200 AD most of these temples had become elaborate institutions which employed hundreds of artisans, dancers, musicians, priests, administrators, servants, etc. They collected taxes from the villages, lent money on interest to traders, etc. organised fairs and markets to which thronged buyers and sellers of goods. Several *mathas* of Saivaite and Vaishnavite sects were established around these temples. These temples thus became centres of political and economic power. Kings and rulers wanted to associate their names with these temples by organising their coronation ceremonies in the temples and by making large gifts to them and by adding to the constructions.

Muslim Sultans and Padshahs did not claim to be incarnations of god but Persian court chronicles described the Sultan as the "Shadow of God". An inscription in the Delhi mosque explained that God chose Alauddin as a king because he had the qualities of Moses and Solomon, the great law-givers of the past. The greatest lawgiver and architect was God Himself. He created the world out of chaos and introduced order and symmetry. As each new dynasty came to power, kings wanted to emphasise their moral right to be the rulers. Constructing places of worship provided rulers with the chance to proclaim their close relationship with God, especially important in an age of rapid political change. Rulers also offered patronage to the learned and pious, and tried to transform their capitals and cities into great cultural centres

that brought fame to their rule and their realm.

It was widely believed that the rule of a just king would be an age of plenty when the heavens would not withhold rain. At the same time, making precious water available by constructing tanks and reservoirs was highly praised. Sultan Iltutmish won universal respect for constructing a large reservoir just outside *Dehli-i kuhna*. It was called the *hauz-i Sultani* or the "King's Reservoir".

۲

Rulers often constructed tanks and reservoirs – big and small – for use by ordinary people.




Fig 24.8 Harmandar Sahib (Golden Temple) with the holy tank in Amritsar.

Rulers and Buildings 209

Free Distribution by Govt. of A.P.

 \bigcirc

 You have read about the shrines of village gods and you have also read about elaborate temples and mosques – why do you think the village shrines and the temples or mosques are so different?

Why were Temples Destroyed?

Because kings built temples to demonstrate their devotion to God and their power and wealth, it is not surprising that when they attacked one another's kingdoms, they often targeted these buildings. In the early ninth century when the Pandyan king Shrimara Shrivallabha invaded Sri Lanka and defeated the king, Sena I (831-851), the Buddhist monk and chronicler Dhammakitti noted: "he removed all the valuables... The statue of the Buddha made entirely of gold in the Jewel Palace... and the golden images in the various monasteries - all these he seized." The blow to the pride of the Sinhalese ruler had to be avenged and the next Sinhalese ruler, Sena II, ordered his general to invade Madurai, the capital of the Pandyas. The Buddhist chronicler noted that the

expedition made a special effort to find and restore the golden statue of the Buddha.

Similarly, in the early eleventh century, when the Chola king Rajendra I built a Shiva temple in his capital he filled it with prized statues seized from defeated rulers. A list included: a Sun-pedestal from the Chalukyas, a Ganesha statue and several statues of Durga; a Nandi statue from the eastern Chalukyas; an image of Bhairava (a form of Shiva) and Bhairavi from the

210 Culture and Communication

Kalingas of Odisha; and a Kali statue from the Palas of Bengal.

Sultan Mahmud of Ghazni was a contemporary of Rajendra I. During his campaigns in the subcontinent he also attacked the temples of defeated kings and looted their wealth and idols. Sultan Mahmud was not a very important ruler at that time. But by destroying temples – especially the one at Somnath – he tried to win credit as a great hero of Islam. In the political culture of the Middle Ages most rulers displayed their political might and military success by attacking and looting the places of worship of defeated rulers.

• In what ways do you think the policies of Rajendra I and Mahmud of Ghazni were a product of their times? How were the actions of the two rulers different?

Imperial Style of the Vijayanagara Period

The city of Vijayanagara was developed by the Rayas to act as the imperial capital of entire South India. Thus they wanted it



Fig: 24.9 Virupaksha Temple in Hampi.



Fig 24.10a Lotus Temple.

to reflect all the important imperial building traditions. They built large temples for Sri Virupaksha, Ramachandra, Krishna and Vitthala using a style that had been developed by Chola and Pandya emperors of Tamil Nadu. This included the Vimanas and the Gopurams. The Rayas paid special attention to the Gopurams which were now built on a scale and height as never before. It consisted of a first floor usually built of solid granite and a series of upper floors made of brick and chunam. These structures of immense scale must have been a mark of imperial authority that often dwarfed the towers on the central shrines. and signaled the presence of the temple from a great distance. They were also probably meant as reminders of the power of kings, able to command the resources, techniques and skills needed to construct these towering gateways. Other distinctive features include mandapas or pavilions and long, pillared corridors that often ran around the shrines within the temple complex. Let us look closely at the Virupaksha temple.

The Virupaksha temple was built over centuries while inscriptions suggest that the earliest shrine dated to the ninth-tenth century. It was substantially enlarged with Free Distribution by Govt. of A.P.




Fig 24.10b Queen's Bath.

the establishment of the Vijayanagara Empire. The hall in front of the main shrine was built by Krishnadevaraya to mark his accession. This was decorated with delicately carved pillars. He is also credited with the construction of the eastern *Gopuram*. These additions meant that the central shrine came to occupy a relatively small part of the complex.

The halls in the temple were used for a variety of purposes. Some were spaces in which the images of gods were placed to witness special programmes of music, dance, drama etc... Others were used to celebrate the marriages of deities. And yet others were meant for showing the replica of deities which were distinct from those kept in the small central shrine.

۲

While the Vijayanagara rulers built these temples on the Tamil Nadu models, they also built elaborate secular royal buildings which were modelled on the style and techniques of the Sultanate architecture. The famous Lotus Mahal (named so by British visitors), Queen's Bath and the Elephant Stables are examples of this style. You can see the use of arches and domes in these buildings. They were coverd with *chunam* plaster and decorated with elaborate floral and bird designs. It appears that these were buildings in which the kings and their nobles lived and displayed their wealth and cosmopolitan taste. However, these buildings do not just copy the designs of the sultanate buildings. They combined designs and



features of southern temples with the arches and domes. This can best be seen in the Lotus Mahal, which was probably a place where the kings held their meetings.

The most impressive remain of Vijayanagara, the Mahanavami Dibba is a very high platform, of 55 feet that is as tall as a five floor building, and 11000 feet in area. Its height was increased at least three times during two hundred years. The sides of the platform were covered with sculptures of various kinds. It did not have a complete building on the top. The platform was covered by cloth shamiana or pandal supported by wooden pillars. On this platform the Vijayanagara kings held their Navaratri Puja and held their Dussera court in which all their subordinate chiefs, nayakas and officers paid their tributes to the Emperor. Ambassadors from Europe and other sultanates also attended the festival.

• Why do you think emperors of large kingdoms tried to use different styles of buildings?

Gardens, Tombs and Forts

Under the Mughals, architecture became more complex. Mughal emperors were personally interested in literature, art and architecture. In his autobiography, Babur described his interest in planning and laying out formal gardens, placed within rectangular walled enclosures and divided into four quarters by artificial channels.

These gardens were called *chahar baghs*, four gardens, because of their symmetrical division into quarters. Beginning with Akbar, some of the most beautiful *chahar baghs* were constructed by Jahangir and Shah Jahan in Kashmir, Agra and Delhi (see Fig 24.11).




Fig 24.10d Mahanavami dibba

212 Culture and Communication

There were s e v e r a l important architectural innovations duringAkbar's reign. For inspiration, A k b a r 's architects ۲

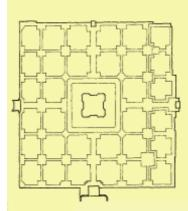


Fig: 24.11 Mughal chahar baghs.

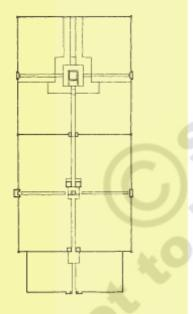


Fig 24.11a The chahar bagh in Humayun's Tomb, Delhi

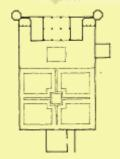


Fig 24.11b Terraced chahar bagh at Shalimar gardens, Kashmir.

Free Distribution by Govt. of A.P.

turned to the tombs of his Central Asian ancestor, Timur. The central towering dome and the tall gateway (*pishtaq*) became important aspects of Mughal architecture, first visible in Humayun's tomb. It was placed in the centre of a huge formal *chahar bagh* and built in the tradition known as "eight paradises" or *hasht bihisht* – a central hall surrounded by eight rooms. The building was constructed with red sandstone, edged with white marble.




Fig: 24.12 A painting of Babur supervising workers laying out a chahar bagh in Kabul. Note how the intersecting channels on the path create the characteristic chahar bagh design.




Fig: 24.13 Tomb of Humayun, Can you see the water channels?

Rulers and Buildings 213

It was during Shah Jahan's reign that the different elements of Mughal architecture were fused together in a grand harmonious synthesis. His reign witnessed a huge amount of construction activity especially in Agra and Delhi. The ceremonial halls of public and private audience (*diwan-i khas* or *am*) were carefully planned. These courts were also described as *chihil sutun* or forty-pillared halls, placed within a large courtyard.

Shah Jahan's audience halls were specially constructed to resemble a mosque. The pedestal on which his throne was placed was frequently described as the *qibla*, the direction faced by Muslims at prayer, since everybody faced that direction when court was in session. The idea of the king as a representative of God on earth was suggested by these architectural features.

The connection between royal justice and the imperial court was emphasised by Shah Jahan in his newly constructed court in the Red Fort at Delhi. Behind balcony of the emperor's throne were a series of *pietra dura* inlays that depicted the legendary Greek god Orpheus playing the flute. It was believed that Orpheus's music could calm ferocious beasts until they

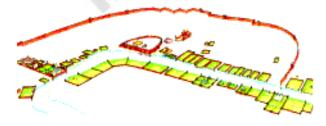


Fig: 24.14 A reconstruction from a map of the river-front garden city of Agra. Note how the garden palaces of the nobles are placed on both banks of the Yamuna. The Taj Mahal is on the left.

214 Culture and Communication



Fig: 24.15 Tajmahal in Agra.

resided together peaceably. The construction of Shah Jahan's audience hall aimed to communicate that the king's justice would treat the high and the low as equals where all could live together in harmony.

۲

In the early years of his reign, Shah Jahan's capital was at Agra, a city where the nobility had constructed their homes on the banks of the river Yamuna. These were set in the midst of formal gardens constructed in the *chahar bagh* format. The *chahar bagh* garden also had a variation that historians describe as the "river-front garden". In this the dwelling was not located in the middle of the *chahar bagh* but at its edge, close to the bank of the river.

Shah Jahan adapted the river-front garden in the layout of the Taj Mahal, the grandest architectural accomplishment of his reign. Here the white marble mausoleum was placed on a terrace by the edge of the river and the garden was to its south. The new city of Shahjahanabad that he constructed in Delhi, the imperial palace

commanded the river-front. Only specially favoured nobles – like his eldest son Dara Shukoh – were given access to the river. All others had to construct their homes in the city away from the River Yamuna.

• You are an artisan standing on a tiny wooden platform held together by bamboo and rope fifty metres above the ground. You have to place an inscription under the first balcony of the Qutb Minar. How would you do this?

Key words :

- 1. Inscriptions
- 2. Monuments
- 3. Dynasty
- 4. Architecture
- 5. Coronation Ceremony



Fig: 24.16 Decorated pillars and struts holding the extension of the roof in Jodh Bai palace in Fatehpur Sikri. These follow architectural traditions of the Gujarat region.

Improve your learning

- 1. How is the "trabeate" principle of architecture different from "arcuate"?
- 2. What is a *shikhara*?
- 3. What are the elements of a Mughal *chahar bagh* garden?
- 4. How did a temple communicate the importance of a king?
- 5. An inscription in Shah Jahan's *diwan-i khas* in Delhi stated: "If there is Paradise on Earth, it is here, it is here, it is here." How was this image created?
- 6. How did the Mughal court suggest that everyone the rich and the poor, the powerful and the weak received justice equally from the emperor?
- 7. The rich and powerful construct large houses today. In what ways were the constructions of kings and their courtiers different in the past?
- 8. Find out whether there is a statue of, or a memorial to a great person in your village or town. Why was it placed there? What purpose does it serve?
- 9. Visit and describe any park or garden in your neighbourhood. In what ways is it similar to or different from the gardens of the Mughals?

Free Distribution by Govt. of A.P.

ACADEMIC STANDARDS

۲

Time should be spent in making sure that children comprehend the passages given in text. In between questions are useful in this context. These questions are of different types that would include the aspects reasoning, cause and effect, justification, mind mapping / concept mapping, observation, analysis, thinking and imagination, reflection, interpreting etc. The key concepts have been discussed subconceptwise in every chapter with examples and also given in the form of keywords.

- 1) **Conceptual understanding:** Promoting learning of basic concepts through inquiry, discussion, reflection giving examples through case studies interpreting, observation etc.
- 2) Reading the text (given), understanding and interpretation : Occasionally there are case studies about farmers, labourers in factory, or images that are used in text which do not directly convey the concept. Time should be given for children to grasp the main ideas, interpret images etc.
- 3) Information skills: Textbooks alone cannot cover all different aspects of social studies methodology. For example children living in an urban area can collect information regarding their elected representatives or children living in the rural area can collect information about the way irrigation / tank facilities are made available in their area. These information may not exactly match with that of the textbooks and will have to be clarified. Representing the information that they have collected through projects are also an important ability. For example if they collect information about a tank they may decide to draw an illustration or map etc along with written material. Or represent the information collected through images or posters. Information skill includes, collection of informatic tabulation / records and analysis.
- 4) **Reflection on contemporary issues and quesioning:** Students need to be encouraged to compare their living conditions along with that of different regions or people from different times. There may not be a single answer to these situations of comparison. Giving reasons for certain happening process and justification of informatic and interpretative.
- 5) **Mapping skills:** There are different types of maps and pictures used in the textbook. Developing ability related to maps as abstract representation of places are important. There are different stages of developing this ability, from creating a map of their classroom to understanding height, distance as represented in a map. There are illustrations, posters and photographs used in the textbook, these images often relate to the text and are not merely for visual effect. Sometimes there are activities like write a caption or read the images that are about architecture etc.
- 6) Appreciation and Sensitivity: Our country has vast diversity in terms of language, culture, caste, religion, gender etc. Social studies does take into consideration these different aspects and encourages students to be sensitive to these differences.

216 Academic Standards

 (\bullet)